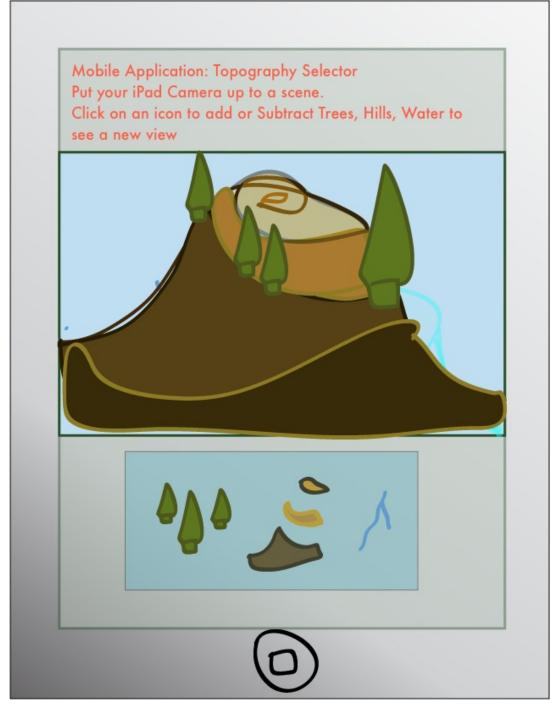
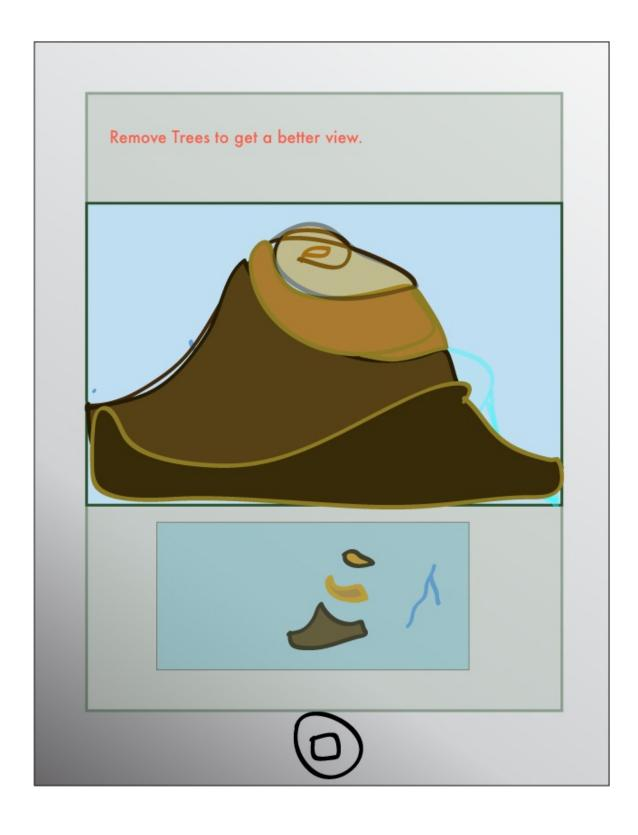

-Outline for Mobile App Mock-Up-





-Remove Hills to uncover Sources of Water-



Animated: Maybe if this was compiled in Final Cut, map areas could be constructed in a three-dimensional frame that articulates mountain heights and water depths. I am considering this to be a survival